

Cathrine Ringstad, SINTEF
Copenhagen 17/05/2023





Zero Emission Network to facilitate CCUS uptake in industry

Objectives

- To enable faster development of CCUS projects in Europe
- Identify potential new Project of Common Interest (PCI) storage
- Contribute to knowledge sharing on key issues relevant deployment of CCUS

industrial clusters across

projects for transport and

to industrial



HORIZON-CSA (Coordination and Support Action)

September 2022 – February 2025



CCUS ZEN regions

Baltic Sea region

Denmark including the easternmost North Sea

Sweden

Finland

Germany

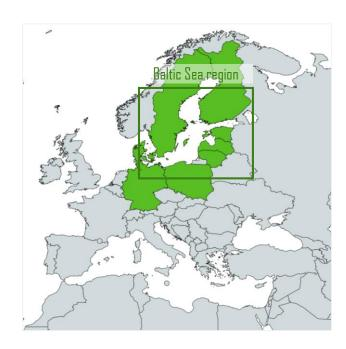
Estonia

Latvia

Lithuania

Poland

Baltic Sea





CCUS ZEN regions



Denmark including the easternmost North Sea

Sweden

Finland

Germany

Estonia

Latvia

Lithuania

Poland

Baltic Sea

Mediterranean Sea region

Spain

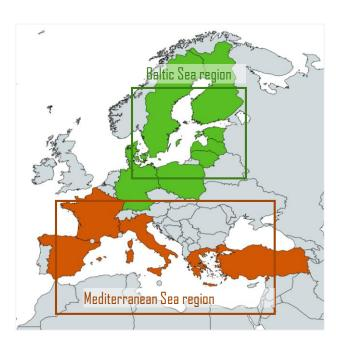
France

Italy

Greece

Türkiye

Mediterranean Sea





Framework for CCUS value chain development

Regional screening

Technical Mapping

- Emission sources
- Storage sites
- Transport infrastructure
- Utilization options
- Renewables

Non-technical Mapping

- Stakeholders needs
- Regulations
- Climate policies
- Funding opportunities

CCUS value chains selection

Value chain scenarios

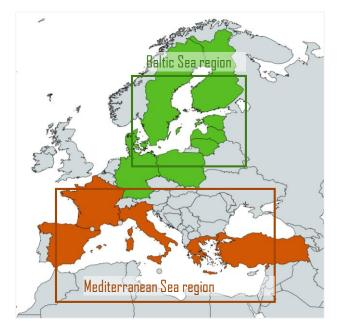
- Value chain integration
- Transport solutions
- Cross-border aspects
- SWOT analysis

CCUS value chain development

Local business models

Case 1: Baltic Sea

Case 2: Mediterranean Sea





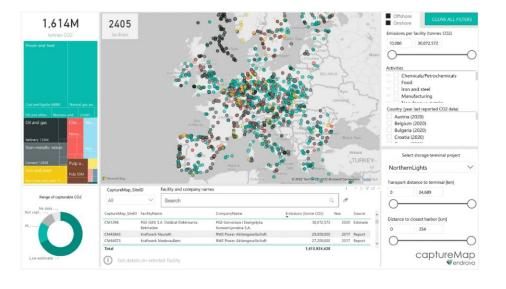
Technical mapping / Emission sources

CaptureMap

vendrava

- EU ETS (EU Emissions Trading System)
- E-PRTR (European Pollutant Release and Transfer Register)
- QA by Endrava
- QA by CCUS ZEN partners

Denmark, Sweden, Finland, Estonia, Latvia, Lithuania, Poland and France



Türkiye

Middle East Technical University (CCUS ZEN partner)



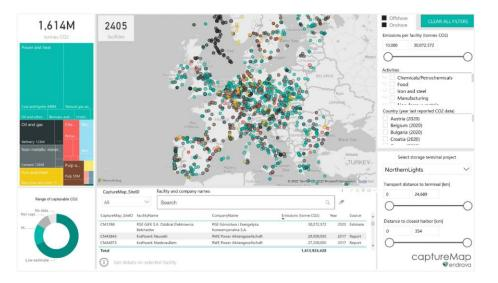
Technical mapping / Emission sources

Attributes

- Location
- Total emissions
- Emission trend
- Longlivety



ARC (https://a-r-c.dk/english/visit-arc/)






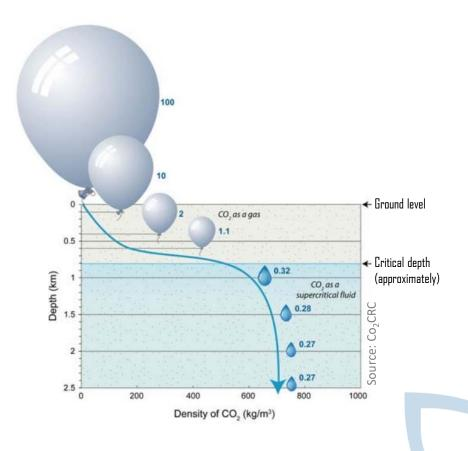


Technical mapping / Geological storage sites

Geological storage

Geological formations are porous








Technical mapping / Geological storage sites

Geological storage

Geological formations are porous



Storage sites

- Deeper than 800 m | CO₂ volume
- High porosity | Storage volume
- High permeability | Injectivity

Overburden layers

Low permeability | Sealing

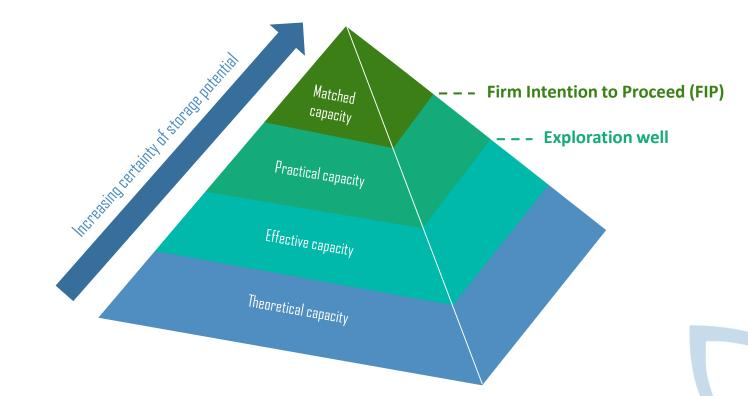




Technical mapping / Geological storage sites

Storage capacity pyramid

Capacity	Assessment	
Matched	Site	
Practical	Prospect	
Effective	Exploration	
Theoretical	Regional	





Technical mapping / Geological storage sites

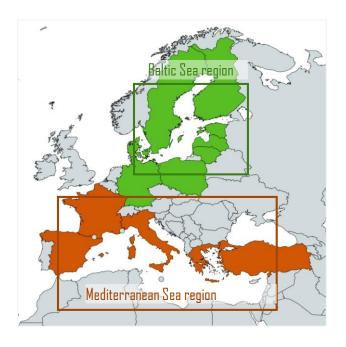
European projects

Short name	Year
GESTECO	2000 - 2003
GeoCapacity	2006 - 2008
CO2Stop	2012 - 2014
NORDICCS	2012 - 2015
Strategy CCUS	2019 - 2022
Strategy Pilot	2021 - 2026

National projects

Country	Year
Sweden	2021
Denmark	2020
Spain	2015
Poland	2014

Projects by universities and research institutions





Technical mapping / Geological storage sites

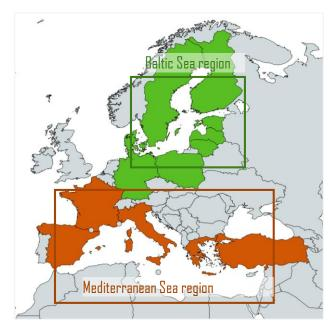
Denmark

Hjelm et al. (2020) Evaluation of the CO_2 storage potential in Denmark

Anthonsen et al. (2014)

 $\frac{\text{Screening for CO}_2}{\text{Baltic Sea}} \text{ storage sites in Southeast North Sea and Southwest}$









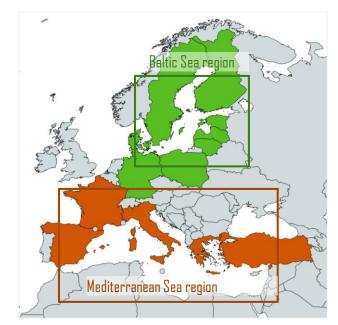
Technical mapping / Geological storage sites

Attributes

- Contour
- On-share or off-share
- Storage type (aquifer or hydrocarbon field)
- Storage capacity
- Storage Readiness Level (SRL)



Contour of prospective storage sites







Connecting emission sources with storage sites

Baltic Sea region

Denmark including the easternmost North Sea

Sweden

Finland

Germany

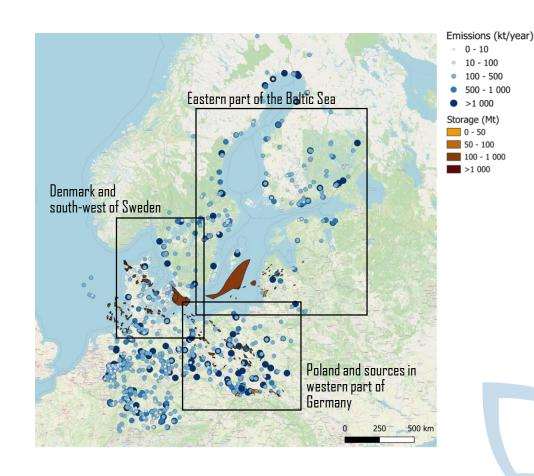
Estonia

Latvia

Lithuania

Poland

Baltic Sea





Connecting emission sources with storage sites

Baltic Sea region

Denmark including the easternmost North Sea

Sweden

Finland

Germany

Estonia

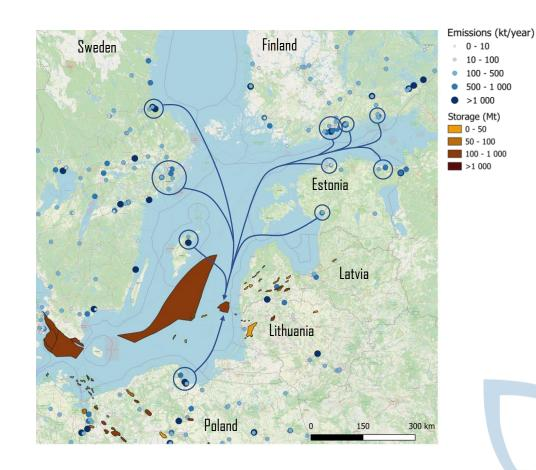
Latvia

Lithuania

Poland

Baltic Sea

Eastern part of the Baltic Sea





Connecting emission sources with storage sites

Baltic Sea region

Denmark including the easternmost North Sea

Sweden

Finland

Germany

Estonia

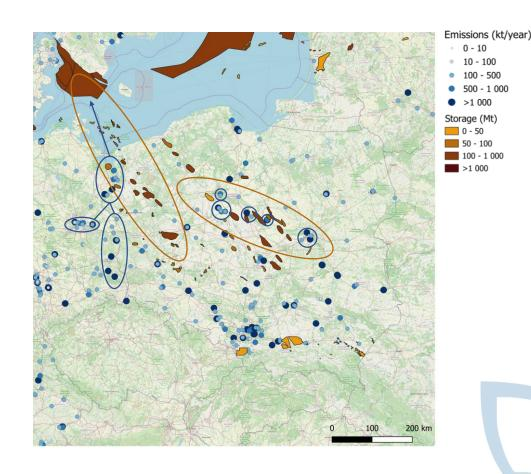
Latvia

Lithuania

Poland

Baltic Sea

Poland and sources in western part of Germany





Connecting emission sources with storage sites

Baltic Sea region

Denmark including the easternmost North Sea

Sweden

Finland

Germany

Estonia

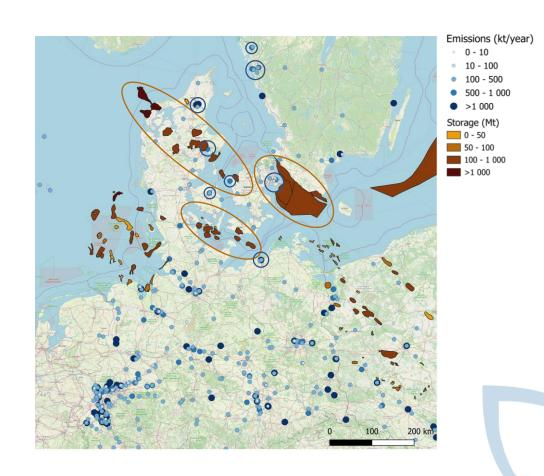
Latvia

Lithuania

Poland

Baltic Sea

Denmark and south-west of Sweden





Connecting emission sources with storage sites

Mediterranean Sea region

Spain

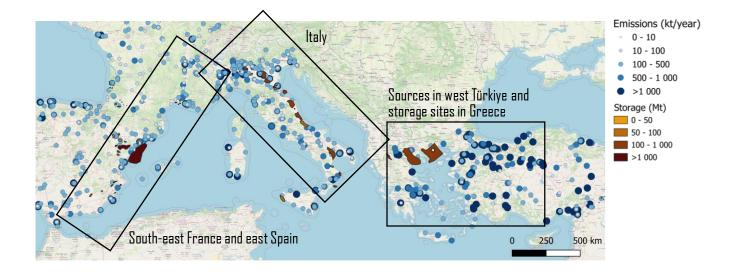
France

Italy

Greece

Türkiye

Mediterranean Sea





Connecting emission sources with storage sites

Mediterranean Sea region

Spain

France

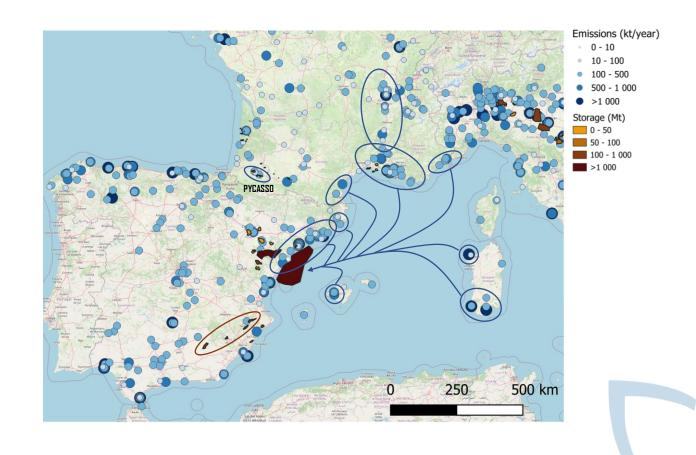
Italy

Greece

Türkiye

Mediterranean Sea

South-east France and east Spain





Connecting emission sources with storage sites

Mediterranean Sea region

Spain

France

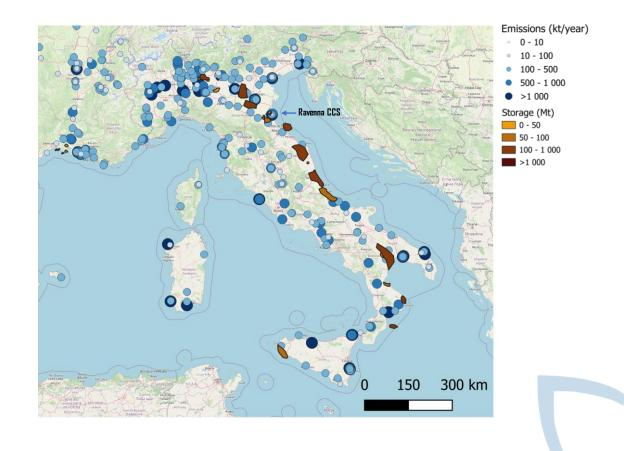
Italy

Greece

Türkiye

Mediterranean Sea

Italy





Connecting emission sources with storage sites

Mediterranean Sea region

Spain

France

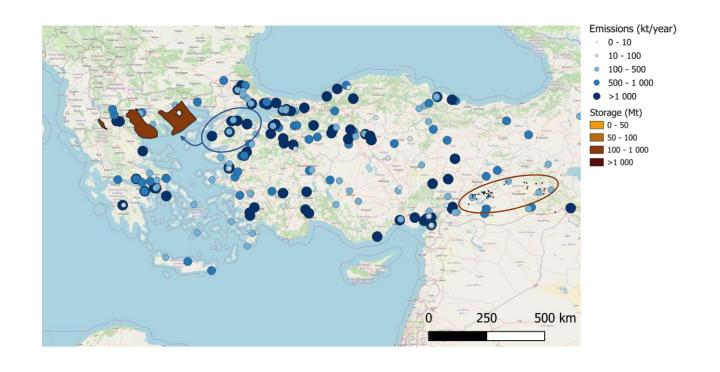
Italy

Greece

Türkiye

Mediterranean Sea

Sources in west Türkiye and storage sites in Greece





Non-technical mapping

Topics

- Policy and public support
- Market readiness and financial aspects
- Legal and regulatory aspects





Non-technical mapping

Topics Webinars

- Policy and public support Wednesday 14 June 10:00 12:00
- Market readiness and financial aspects Friday 24 June 10:00 12:00
- Legal and regulatory aspects Tuesday 2 May 10:00 12:00





Non-technical mapping

Topics Webinars

- Policy and public support Wednesday 14 June 10:00 12:00
- Market readiness and financial aspects Wednesday 28 June 10:00 12:00
- Legal and regulatory aspects Tuesday 2 May 10:00 12:00
 - London Protocol
 - Helsinki Convention

Protection of the Marine Environment of the Baltic Sea Area

Barcelona Convention

Protection of the Mediterranean Sea against Pollution





Framework for CCUS value chain development

Regional screening

Technical Mapping

- Emission sources
- Storage sites
- Transport infrastructure
- Utilization options
- Renewables

Non-technical Mapping

- Stakeholders needs
- Regulations
- Climate policies
- Funding opportunities

CCUS value chains selection

Value chain scenarios


- Value chain integration
- Transport solutions
- Cross-border aspects
- SWOT analysis

CCUS value chain development

Local business models

Case 1: Baltic Sea

Case 2: Mediterranean Sea





Zero Emission Network to facilitate CCUS uptake in industry

Partners





Internship at SINTEF: Cécile Biragnet from l'Ecole Polytechnique (Palaiseau, France)





Zero Emission Network to facilitate CCUS uptake in industry

Networking partners



A.SPIRE

DNV









BGR

ENeRG



Copenhagen (C4)





Mongstad











ECCSEL ERIC



Endrava

Latvenergo





Eni













Geological and Mining Institue

of Spain (IGME), Spanish National Research Council



Heidelberg Materials



Holcim Innovation Center









Pentair









Ventspils nafta terminals SIA



Chemical Business Association of Tarragona





Port of Antwertp-Bruges





















Gassnova

Piicto by Marseille Fos







Latvian Hydrogen Association

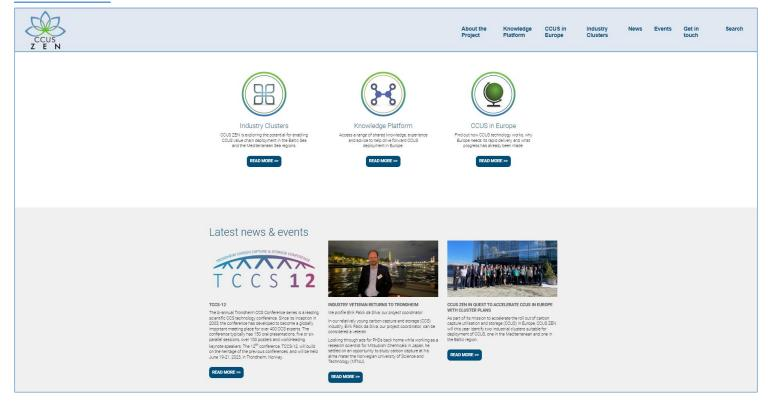






Zero Emission Network to facilitate CCUS uptake in industry

www.ccuszen.eu





Zero Emission Network to facilitate CCUS uptake in industry

Workshop 7 – 8 March in Copenhagen hosted by Rambøll



Next Workshop: noon 9 - noon11 October in Madrid to be hosted by carboncause/nexwell





This project has received funding from the European Union's Horizon Europe research and innovation programme under grant agreement No 101075693



This project has received funding from UK Research and Innovation - Innovate UK under Innovation Funding Service (ISF)